Coordinating the Process: Tennessee Weekly Drought Summary

William Tollefson, Andrew Joyner, & Dalton Van Stratten




Website: www.etsu.edu/tn-climate

Email: tnclimate@etsu.edu

TN Drought StoryMap

- We meet weekly on Monday afternoons to make our DM recommendations
- Dalton updates the StoryMap with our commonly used indicators prior to that meeting
- The ESRI StoryMap platform
 - Included in university's license, free for us to use
 - Uses web mapping techniques taught in our courses
 - Relatively quick and easy to update



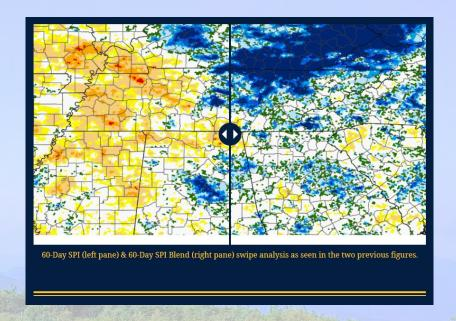


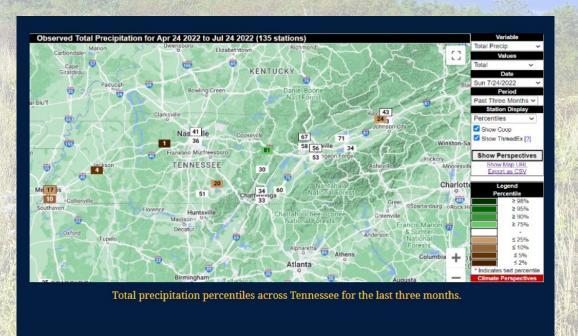
TN Drought StoryMap

- Brings together tools from many sources into one unified website
 - Inspired by Drought.gov

• Uses:

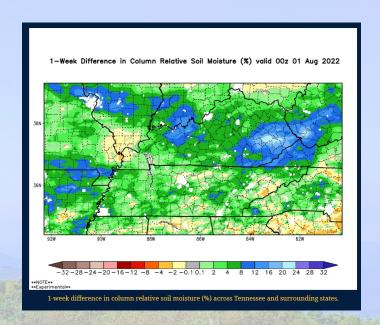
- Currently just used internally
- Hope to share with partners across the state/region to share our process and see if they have different data or information for us to consider
- Eventually we will have a public version






TN Drought StoryMap

- We currently rely on outside data sources, but have worked with partners to gain more data for Tennessee
- Working towards building a Mesonet including soil moisture sensors which will help us in drought monitoring and give us more ground-truth data to compare with remotely sensed data
- StoryMaps could be a great way to share Mesonet data once we have it





Let's Check it out



Coordinating the Process: Tennessee Weekly Drought Summary

William Tollefson, Andrew Joyner, & Dalton Van Stratten



Website: www.etsu.edu/tn-climate

Email: tnclimate@etsu.edu